Drain: PARK NORTH WESTERN DRAW	Drain #:/ <u>36</u>
Improvement/Arm: RARK NORTHAN	
Operator: <u>10H</u>	
Drain Classification: Urban/R	

# **GIS Drain Input Checklist**

•	Pull Source Documents for Scanning	970
•	Digitize & Attribute Tile Drains	Na
٠	Digitize & Attribute Storm Drains	-9 <sup>24</sup>
٠	Digitize & Attribute SSD	<i>911</i>
٠	Digitize & Attribute Open Ditch	q11
٠	Stamp Plans	gn
•	Sum drain lengths & Validate	JN
٠	Enter Improvements into Posse	<i>ju</i>
•	Enter Drain Age into Posse	
٠	Sum drain length for Watershed in Posse	
•	Check Database entries for errors	<i>jų</i>

.

# Gasb 34 Footages for Historical Cost Drain Length Log

Drain-Improvement: PARK NORTH WESTERN DRMN-PARK NORTH WESTERN - RECENSTRUCTION

					de Anlistation	licable
Drain Type:	Size:	Lenath Surene we Reform	Length (DB Query)	Length Reconcile	Price:	Cost:
550	84	1,280'	1,280'	K		
RCP	184	25'	25'	ø		
	27*	80'	80'	ø		
43"x 27" (Tww)	<u> </u>	440'	226'	-2201		
OPKN OTTEN		<u> </u>	30'	+30		

Sum:

1825' 1635' -190'

1


Final Report:\_\_\_\_\_

Comments:

\* 220 AMAAUEL

SR ADD AS OLSANDER ON OPENDATER LENGTH

This copy printed from the Digital Archive of the Hamilton County Surveyor's Office; One Hamilton Co. Square, Ste. 188, Noblesville, In 46060



To: Hamilton County Drainage Board

Re: Park Northwestern Drain

Suite 146 One Hamilton County Square Noblesville, Indiana 46060-2230 July 15, 1999

Attached are plans and the schedule of assessments for the reconstruction of the Park Northwestern Drain.

This Drain was constructed originally in 1980 and is currently on a maintenance program. Reconstruction is required at this time due to the siltation of the swale and detention area, failure of the subsurface drain and the proposed reconstruction of St. Rd. 421.

The reconstruction will consist of the following items:

- A. Installing 8" subsurface drain from the North side of Northwestern Drive through the detention area and outletting on the West side of the basin into the 27" RCP installed as part of the drainage system for Mayflower Transit in Boone County.
- B. Installing a 43" x 27" RCP under Northwestern Drive to replace the existing pipe.
- C. Install twin 27" RCP's as outlets to the detention area.
- D. Regrade open ditch and detention area North of Northwestern Drive.

Items B and C are needed in order to provide for the additional flows for the proposed reconstruction of S.R. 421.

The cost estimate for the work is as follows:

r

Item Installed	Quantity	Unit Cost	Total Cost
8" dual wall perforated plastic tile installed with #8			
stone bedding	1,280 LFT	\$9.00 LFT	\$11,520.00
8" risers with beehive casting	2	\$200.00 ea.	\$ 400.00
Core 27" RCP for the 8" SSD	1	\$250.00 ea.	\$ 250.00
Regrading ditch and leveling spoils	1,290 LFT	\$ 6.00/LFT	\$ 7,740.00
Seeding	4 ac.	\$1,000.00/ac.	\$ 4,000.00
Reno mattress with Rip Rap	85 tons	\$ 36.00/ton	\$ 3,060.00
Contingencies	15%	\$85,350.00	\$12,803.00
State Highway			
43" x 27" RCP pipe installed with #8 stone bedding	440 LFT	\$75.00/LFT	\$33,000.00
43' x 27" RCP pipe endsections installed with #8 stone bedding	4	\$1,750.00 ea.	\$ 7,000.00
Bitumnous street repair For Northwestern Drive	116 SYS	\$105.00/SYS	\$12,180.00
27" RCP pipe installed with #8 stone bedding	80 LFT	\$ 65.00/LFT	\$ 5,200.00
18" RCP pipe installed with #8 stone bedding	25 LFT	\$ 20.00/LFT	\$ 500.00
2' x 2' box with beehiv casting installed	e 1	\$500.00 ea.	\$ 500.00
Total Cost Estimate State Highway-Special a	\$98,153.00 \$58,380.00		

Due to the project being within already platted easements, no damages to landowners will result by the reconstruction of this drain. Therefore, damages shall be set at \$0.00.

The cost of the new pipe under Northwestern Drive; the new 27" pipe at the county line and the 18" pipe South of Northwestern Drive is due to the State's proposed reconstruction of S.R. 421 and the higher rates of flow which will result because of the work. Therefore, the cost of this work, \$58,380.00, shall be assessed to the State Highway as a special assessment.

The remainder of the cost, \$39,773.00 shall be spread over the entire drainage shed. I have reviewed the plans and believe the drain will benefit each tract equally. Therefore, I recommend each tract be assessed equally. I recommend each tract within the drainage shed be assessed \$230.00 per acre without a minimum assessment for reconstruction.

Currently the drain is assessed for maintenance at a rate of \$20.00 per acre, \$20.00 minimum which brings in \$2,282.40 annually. Current balance in the maintenance fund is \$7,710.12. Therefore, I recommend no increase in the annual maintenance assessment.

I believe this proposed drain meets the requirements for Urban Drain Classification as set out in IC 36-9-27-67 to 69. Therefore, this drain shall be designated as an Urban Drain.

I recommend a hearing be set for this proposal on August 23, 1999

Ke**x**ton C. Ward Hamilton County Surveyor

KCW/llm

This copy printed from the Digital Archive of the Hamilton County Surveyor's Office; One Hamilton Co. Square, Ste. 188, Noblesville, In 46060

STATE OF INDIANA

COUNTY OF HAMILTON )

BEFORE THE HAMILTON COUNTY DRAINAGE BOARD NOBLESVILLE, INDIANA

IN THE MATTER OF THE RECONSTRUCTION OF THE Park Northwester Drain

### FINDINGS AND ORDER FOR RECONSTRUCTION

SS:

The matter of the proposed Reconstruction of the Park Northwester Drain came before the Hamilton County Drainage Board for hearing on August 23, 1999, on the Reconstruction Report consisting of the report and the Schedule of Damages and Assessments. The Board also received and considered the written objections of owners of certain lands affected by the proposed Reconstruction, said owners being:

Evidence was heard on the Reconstruction Report and on the aforementioned objections.

The Board, having considered the evidence and objections, and , upon motion duly made, seconded and unanimously carried, did find and determine that the costs, damages and expenses of the proposed Reconstruction will be less than the benefits accruing to the owners of all land benefited by the Reconstruction.

The Board having considered the evidence and objections, upon motion duly made, seconded and unanimously carried, did adopt the Schedule of Assessments as proposed, subject to amendment after inspection of the subject drain as it relates to the lands of any owners which may have been erroneously included or omitted from the Schedule of Assessments.

The Board further finds that it has jurisdiction of these proceedings and that all required notices have been duly given or published as required by law.

Wherefore, it is ORDERED, that the proposed Reconstruction of the Spring Mill Run Drain be and is hereby declared established. Park Northwestern

Thereafter, the Board made inspection for the purpose of determining whether or not the lands of any owners had been erroneously included or excluded from the Schedule of Assessments. The Board finds on the basis of the reports and findings at this hearing as follows:

AINAGE BOARD HAMILTO

PRESI

Member

Membe

ATTEST Executive Secretar

BEFORE THE HAMILTON COUNTY DRAINAGE BOARD IN THE MATTER OF Park Northwestern-Reconstruction

NOTICE


To Whom It May Concern and:\_\_\_\_\_

Notice is hereby given of the hearing of the Hamilton County Drainage Board on the Park Northwestern Drain on August 23, at 9:15 A.M. in Commissioners Court, Hamilton County Judicial Center, One Hamilton County Square, Noblesville, Indiana, and which construction and maintenance reports of the Surveyor and the Schedule of Assessments made by the Drainage Board have been filed and are available for public inspection in the office of the Hamilton County Surveyor.

Hamilton County Drainage Board

'Attest: Kunkrey Wallow

ONE TIME ONLY



To: Kent Ward Hamilton County Surveyor

**RE:** Park Northwestern Reconstruction

# FINAL INSPECTION REPORT

Please regard this letter as the Inspector's Final Report on the Park Northwestern Regulated Drain Reconstruction, located in Section 7, Township 17 North, Range 3 East in Clay Township in Hamilton County. As of the date above I do hereby attest to and agree that the design plans and additional change order has been done by Corbitt & Sons Construction.

All grade checks and asbuilts have been completed by this Office. All other inspections have been performed by myself. Notarized statement of all expenses incurred for labor and materials paid and received. All Claims have been paid, the retainage from these claims will be held until seed germination has occurred or reseeding is done in the spring of 20001

Claim Order #1	\$74,532.25
Claim Order #1 Retainage	+\$13,152.75
Total	
Change Order #1	\$1275.00
Retainage	
Total	\$1,500.00
Claim Order #1	\$74,532.25
Change Order #1	+\$1.275.00
Total Claim Orders	\$75,807.25
Total Claim Orders	\$75.807.25
Total Amount Retained	+ \$13 377 75
Total Reconstruction Cost	
Total Reconstruction Cost	\$89,185,00
Contractor's Bid	
Difference In Cost Due To Change Order	

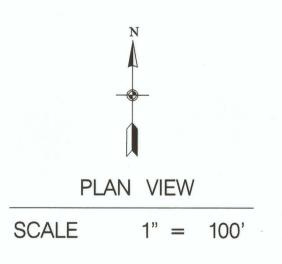
Engineers Estimate\$98,153.00	1
Claims Paid to Date\$75,807.25	
Retainage\$13,377.75	
Difference between Engineer's and Contractor's Cost\$8,968.00	'n
	<u>ر</u>

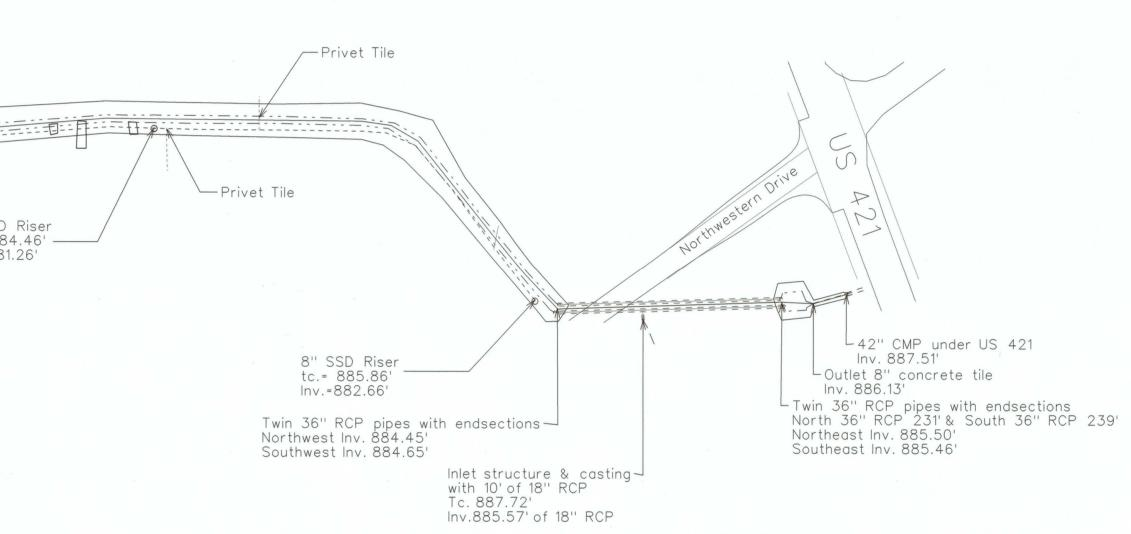
ø

Sincerely,

nning Kurt J. Wanninger, Permit Inspector

ς. Privet tile -and swale Sanitary Manhole A - T 8'' SSD Riser tc.= 884.46' —— Inv.=881.26' Twin 27" RCP pipes with endsections North 27" RCP 44'& South 27" RCP 44' Northeast Inv. 880.79' Southeast Inv. 880.89' Northwest Inv. 880.57' Southwest Inv. 880.54' — 8'' SSD outlet inv.=878.96' \_\_\_FL 27'' Twin RCP North Inv. 878.13' South Inv. 877.94'





5

Park Northwestern Asbuilt

